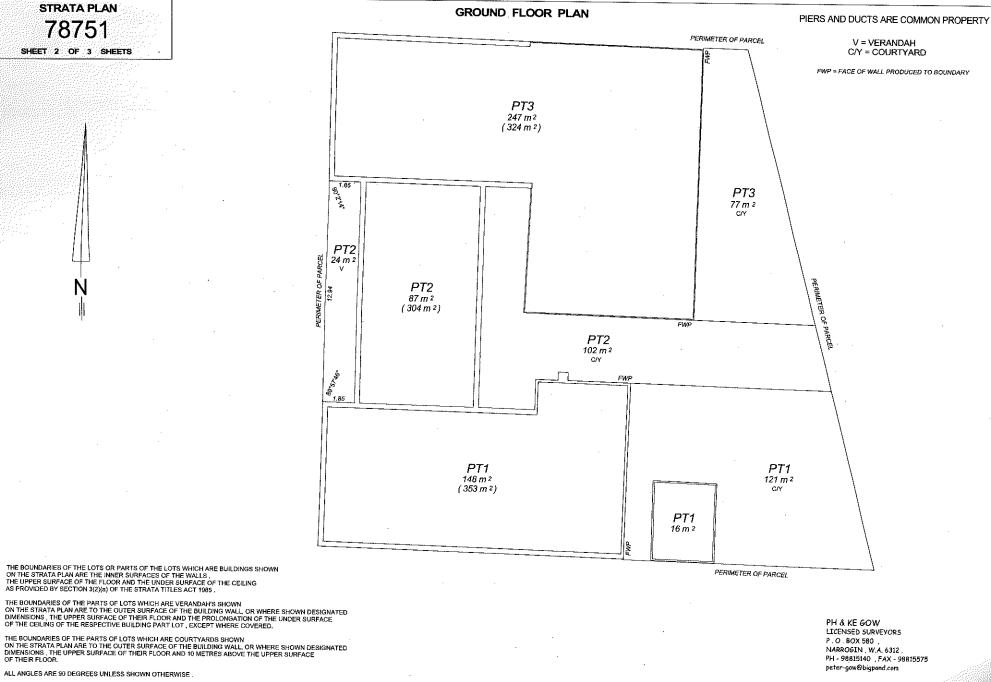


HELD BY LANDGATE IN DIGITAL FORMAT ONLY

 $\mathcal{M}$ 



ALL DISTANCES ARE FROM THE EXTERNAL SURFACE OF THE BUILDING WALLS UNLESS SHOWN OTHERWISE .

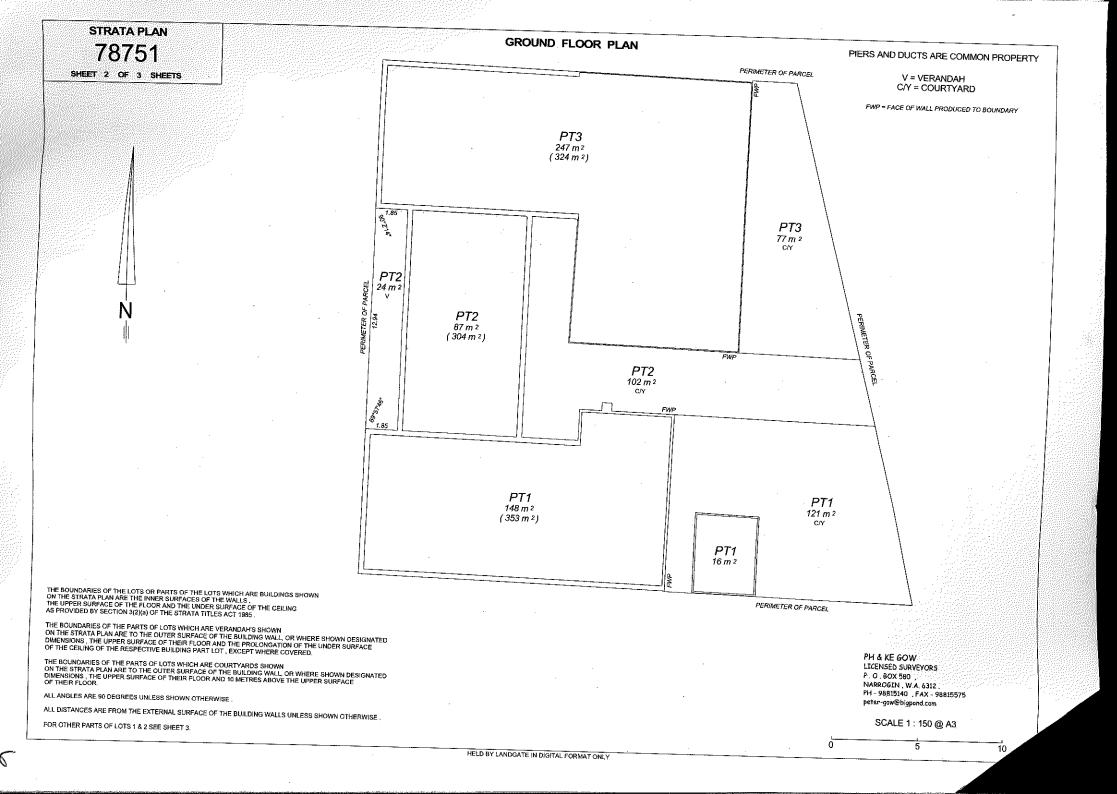
FOR OTHER PARTS OF LOTS 1 & 2 SEE SHEET 3.

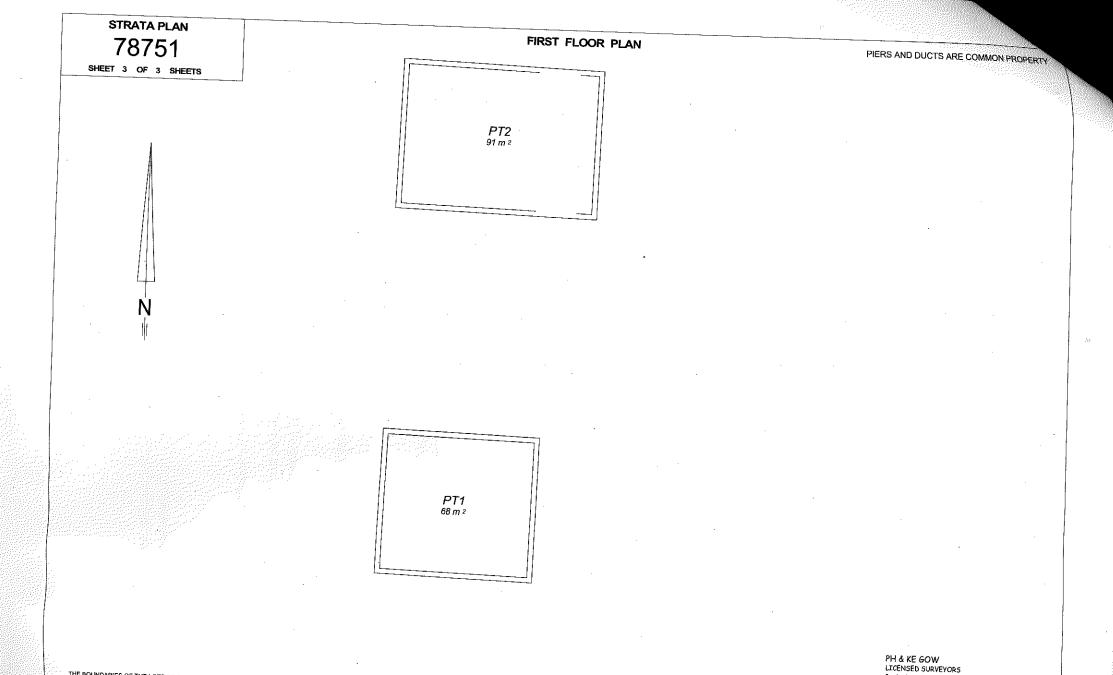
SCALE 1 : 150 @ A3

5

10

0





THE BOUNDARIES OF THE LOTS OR PARTS OF THE LOTS WHICH ARE BUILDINGS SHOWN ON THE STRATA PLAN ARE THE INNER SURFACES OF THE WALLS , THE UPPER SURFACE OF THE FLOOR AND THE UNDER SURFACE OF THE CEILING AS PROVIDED BY SECTION 3(2)(a) OF THE STRATA TITLES ACT 1985 .

FOR LOT 3 AND OTHER PARTS OF LOTS 1 & 2 SEE SHEET 2.

K

HELD BY LANDGATE IN DIGITAL FORMAT ONLY

NARROGIN , W.A. 6312 . PH - 98815140 , FAX - 98815575 peter-gow@bigpond.com

5

P.O. BOX 580 ,

0

SCALE 1 : 150 @ A3

10