

MINUTES TOWNSCAPE ADVISORY COMMITTEE MEETING

28 SEPTEMBER 2021

The Chief Executive Officer recommends the endorsement of these minutes at the next Meeting of Townscape Advisory Committee.					
Signed: (CEO)	Date	3 October 2021			

These minutes were confirmed at the Townscape Advisory Committee Meeting held 15 February 2022

Signed: (Presiding Member at the meeting at which minutes were confirmed)

Acknowledgement of Noongar People

The Shire of Narrogin acknowledges the Noongar people as traditional custodians of this land and their continuing connection to land and community. We pay our respect to them, to their culture and to their Elders past and present.

Naatj ngiyan Birdiya Gnarojin kep unna nidja Noongar Moort ngaala maya nidja boodjera baarlap djoowak karlerl koolark. Ngalak niny ngullang karnan balang Bibolman baalap borong koora wer boorda.

Electronic copies of minutes and agendas are available for download from the Shire of Narrogin website www.narrogin wa.gov.au

Alternative formats are also available upon request, including large print, electronic format (disk or emailed), audio or Braille

DISCLAIMER

Council and Committee agendas, recommendations, minutes and resolutions are subject to confirmation by the Council or Committee and therefore, prior to relying on them, one should refer to the subsequent meeting of Council or the Committee with respect to their accuracy.

No responsibility whatsoever is implied or accepted by the Shire of Narrogin for any act, omission or statement or intimation occurring during Council/Committee meetings or during formal/informal conversations with staff.

The Shire of Narrogin disclaims any liability for any loss whatsoever and howsoever caused arising out of reliance by any person or legal entity on any such act, omission or statement or intimation occurring during Council/Committee meetings or discussions. Any person or legal entity who acts or fails to act in reliance upon any statement does so at that person's or legal entity's own risk.

In particular and without derogating in any way from the broad disclaimer above, in any discussion regarding any planning application or application for a license, any statement or limitation or approval made by a member or officer of the Shire of Narrogin during the course of any meeting is not intended to be and is not taken as notice of approval from the Shire of Narrogin. The Shire of Narrogin warns that anyone who has an application lodged with the Shire of Narrogin must obtain and should only rely on WRITTEN CONFIRMATION of the outcome of the application, and any conditions attaching to the decision made by the Shire of Narrogin in respect of the application.

Please note that meetings may be recorded for minute taking purposes.

CONTENTS

1.	OFFICIAL OPENING	5
2.	RECORD OF ATTENDANCE/APOLOGIES	5
3.	DECLARATION OF INTEREST BY COMMITTEE MEMBERS AND COUNCIL EMPLOYEES IN MATTERS INCLUDED IN THE MEETING AGENDA	5
4.	CONFIRMATION OF MINUTES OF PREVIOUS MEETING OF THE TOWNSCAPE ADVISORY COMMITTEE	6
5.	ANNOUNCEMENTS BY THE PERSON PRESIDING WITHOUT DISCUSSION	6
6	MATTERS WHICH REQUIRE DECISIONS	6
7	MATTERS FOR DISCUSSION / INFORMATION	12
	7.1 DRAFT NARROGIN HERITAGE RAILWAY PRECINCT CONCEPT PLAN	6
8.	STATUS REPORT UPDATE	12
9.	GENERAL BUSINESS	12
10.	CLOSURE OF MEETING	12

TOWNSCAPE ADVISORY COMMITTEE 28 SEPTEMBER 2021

1. OFFICIAL OPENING

The Presiding Member declared the meeting open at 5:35 pm.

2. RECORD OF ATTENDANCE/APOLOGIES

Committee Members (Voting)

Cr C Bartron (Presiding Member)

Cr J Early

Ms B Thomas – Arts Narrogin

Ms D Broad - Community member

Staff (Non voting)

Mr J Warburton – A/ Executive Manager Technical and Rural Services (A/EMTRS) Mrs W Russell – Executive Support Officer (Minutes)

Apologies

Mrs V Chadwick - Community member (Disability)

Mr B O'Neill - Narrogin Chamber of Commerce

Mr T Evans – Executive Manager Technical and Rural Services (Annual Leave)

Absent

Mr M Wray – Highbury District Community Council

Ms G Kami - Community member

Visitors

Cr B Seale

3. DECLARATION OF INTEREST BY COMMITTEE MEMBERS AND COUNCIL EMPLOYEES IN MATTERS INCLUDED IN THE MEETING AGENDA

Nil

4. CONFIRMATION OF MINUTES OF PREVIOUS MEETING OF THE TOWNSCAPE ADVISORY COMMITTEE

OFFICER'S RECOMMENDATION AND COMMITTEE RESOLUTION

Moved: Cr J Early Seconded: Ms B Thomas

That the minutes of the Townscape Advisory Committee Meeting held on 10 August 2021 be confirmed, as an accurate record of the proceedings.

CARRIED 4/0

5. ANNOUNCEMENTS BY THE PERSON PRESIDING WITHOUT DISCUSSION

Cr Bartron (Presiding Member) offered condolences to Vicki Chadwick on the sudden death of her husband Richard on behalf of the committee.

Cr Bartron noted that this is the last meeting of this committee and thanked all of the committee members for their contribution.

6 MATTERS WHICH REQUIRE DECISIONS

6.1 DRAFT NARROGIN HERITAGE RAILWAY PRECINCT CONCEPT PLAN

Eile Deference	File No.
File Reference	File No
Disclosure of Interest	Neither the Author nor Authorising Officer have any Impartiality, Financial or Proximity Interests that requires disclosure.
Applicant	Nil
Previous Item Numbers	Item 10.1.1, resolution 1120.002, OCM 24 November 2020 and Item 10.1.1, resolution 0221.002, OCM 24 February 2021 relate.
Date	6 September 2021
Author	Torre Evans – Executive Manager Technical & Rural Services
Authorising Officer	Dale Stewart – Chief Executive Officer
Ass. I	

Attachments

1. Draft Narrogin Heritage Railway Precinct Concept Plan

Summary

The Draft Narrogin Heritage Railway Precinct Concept Plan (RPCP) Attachment 1, is presented to the Townscape Advisory Committee (TAC) for discussion and to be advertised for public comment for a period of 30 days. After the public consultation period, all comments received by the administration, are to be presented back to the TAC for further discussion and recommendation to Council.

Background

The (RPCP) is a concept design submitted by the consultant - Office of Regional Architecture (ORA) in consultation and engagement by the Shire's Chief Executive Officer (CEO).

A verbal brief was given to ORA by the CEO at a meeting held 22 March 2021, whereby the concept needed to encapsulate, in a rough sketch, the Railway Precinct and its connections to the Narrogin CBD and Gnarojin Park, inclusive of the universal access routes.

The RPCP was tabled at Councils Monthly Briefing Session in August 2021 by the CEO for comment, with the consultant's author Rosalie Pech Eva in attendance, to address the document and to clarify any questions from Elected Members present.

Elected members present that evening were very receptive of the concept plan with positive comments received. It was agreed by Elected Members present that the RPCP should be directed to the TAC in the first instance for discussion and for the public comment process. Any comments received by the Administration are then proposed to be directed back to the TAC for consideration prior to the TAC making recommendation to Council on the RPCP.

Consultation

Consultation has been entered into with Elected Members and Senior Staff present at the 11 August 2021 Monthly Briefing Session and the Manager Community, Leisure & Culture.

Consultation with the TAC via this report will occur at the TAC meeting 28 September 2021.

It is proposed to advertise the RPCP to the public for a period of 30 days consistent with Council Policy 1.14 Community Engagement Policy. All comments received via this process will be directed back to the TAC for further consultation, prior to a recommendation to Council by the TAC.

Statutory Environment

Sections of Acts, Regulations and/or Local Laws that apply/relate to this item include:

- Heritage Act 2018
- Shire of Narrogin Local Heritage Survey 2019.

Policy Implications

Council Policy 1.14 Community Engagement Policy relates.

Financial Implications

The cost to bring the RPCP to reality, has not been calculated in detail at this stage. After the public consultation process and upon final adoption of the plan would be the optimum time to cost up the plan however a conservative estimate would be in the vicinity of several hundred thousand dollars to a few million dollars dependant on the extent of detail to which the RPCP is followed and interpreted. The project could be staged over several years, depending on funding opportunities.

Funding could be by grant funding (preferable), or a combination of grant funding together with a municipal component. There may also be opportunity for corporate or commercial funding considering the potential for the Dome Company activating in Narrogin at the Horden Hotel.

Any expenditure towards this project would need to be considered in the context of the Shire's Long Term Financial Plan and Annual Budgeting process' and would need to be considered in the context of other competing projects, and the Council of the day.

Strategic Implications

Shire of Narrogin Strategic Community Plan 2017-2027				
Objective:	1.	Economic Objective (Support growth and progress, locally and regionally)		
Outcome:	1.1	Growth in revenue opportunities		
Strategy:	1.1.1	Attract new industry, business, investment and encourage diversity whilst encouraging growth of local business		
Strategy:	1.1.2	Promote Narrogin and the Region		
Outcome:	1.2	Increased Tourism		
Strategy:	1.2.1	Promote, develop tourism and maintain local attractions		
Objective:	2.	Social Objective (To provide community facilities and promote social interaction)		
Outcome:	2.3	Existing strong community spirit and pride is fostered, promoted and encouraged		
Outcome:	2.4	Cultural and heritage diversity is recognised		
Strategy:	2.4.1	Maintain and enhance heritage assets		
Objective:	3.	Environment Objective (Conserve, protect and enhance our natural and built environment)		

Comment/Conclusion

At the Ordinary Council Meeting held 24 November 2020, in respect to the Conservation Management Strategy and Adaptive Reuse Strategy Narrogin Railway Station & Goods Shed (item 10.1.1) prepared by consultant Heritage Intelligence, Council resolved (Resolution 1120.002) in part at point 1, to receive the Conservation Management Strategy (2020) for the Narrogin Railway Station.

At the Ordinary Council Meeting held 24 February 2021, in respect to the Shire of Narrogin Adaptive Reuse Strategy Narrogin Railway Station and Goods Shed "The Heart of the Town", Council resolved to endorse the Adaptive Reuse Strategy (resolution 0221.002, point 2).

Both these documents form a guide for the strategic direction of the reactivation and refurbishment of this valuable and much loved community asset.

In the 2020/21 Financial Year, the Shire received \$411,911 Local Roads and Community Infrastructure Program (LRCI 1) Federal grant funding together with \$188,089 from the Shire's Economic Development Reserve for the restoration of the Narrogin Train Station. A further \$150,000 of municipal funding was also allocated to this project for the construction of a car park (now complete) to service the Train Station, totalling \$750,000 of funding. At the time of writing this report, the project of restoring the Train Station is estimated to be 75% complete with the remaining funding required to finish the project, carried over into the 2021/22 Budget.

The commissioning of the RPCP was to reinforcement of the importance of and interpretation of Narrogin's' Railway Heritage within the CBD and in relation to the potential Horden Hotel Redevelopment, including aspects relating to Mackie Park and Railway Heritage infrastructure generally.

Key ideas relevant to the RPCP include:

1. Streets

- Protect the important buildings and streetscapes of this precinct
- Improve pedestrian links through the precinct
- Build on the leafy green character of the CBD

2. Developing a Civic and Cultural heart

- Build and enhance existing civic amenities
- Create a central civic space in the CBD
- Increase links between eastern parkland and town centre
- Develop opportunities for cultural and community buildings and facilities

3. Improve visitor experience

- Develop the Rail Heritage theme through the town centre with historic interpretation and street furniture
- Relocate the visitors centre to within the newly created civic and cultural heart.
- Provide access and parking suitable for large vehicles within close proximity to visitor centre

4. Greening the CBD

- Build on the existing leafy character within the town
- Improve pedestrian amenities including shade and shelter
- Reduce the 'heat island' effect in the summer months
- Improve amenities for motorists including parking under shade

5. Walkability

- Develop a consistent palette of materials and quality within the town centre
- Increased shaded pathways
- Ensuring paths are linked to key areas
- Ensuring pathways are accessible for the whole community
- Develop a signage scheme throughout the town

As previously stated, it was agreed by Elected Members present at the 11 August 2021 MBS, that the RPCP should be directed to the TAC in the first instance for discussion and for TAC to facilitate the public comment process. Any comments received by the Administration are then proposed to be directed back to the TAC for consideration, prior to the TAC making recommendation to Council on the RPCP.

Voting Requirements

Simple Majority

OFFICER'S RECOMMENDATION AND COMMITTEE RESOLUTION

Moved: Cr J Early Seconded: Ms B Thomas

That with respect to Draft Narrogin Heritage Railway Precinct Concept Plan, the Townscape Advisory Committee:

- 1. Receive the draft concept plan at Attachment 1 for discussion;
- 2. Request the administration to advertise the draft concept plan for a period of 30 days consistent with Council Policy 1.14 Community Engagement Policy; and
- 3. Consider any comments received from the public, during the advertising period, and make a recommendation to Council on the endorsement of the document with amendments, if any.

Note During discussion the committee emphasised that they felt that the pedestrian crossing was an important element of the plan. They also requested information on the current situation with the train and signal box.

Action: The administration investigate the current situation regarding the train and the signal box and report back to the committee.



2 Lennard Street cnr Robinson Rd Brookton WA 6306 PO Box 102 Brookton WA 6306

T. (08) 9699 6474

admin@regionalarchitect.com.au www.regionalarchitect.com.au

ABWA Reg #3315 ABN 52 624 524 590



Narrogin Heritage Railway Precinct Masterplan

Prepared for the Shire of Narrogin **REVISION:** A Issued: 7 July 2021



HERITAGE ARTIFACTS

- 1. RAILWAY STATION (FUTURE VISITORS CENTRE)
- 2. GOODS SHED (FUTURE MUSEUM & COMMUNITY USE)
- 3. RAILWAY INSTITUTE (FUTURE ART GALLERY/ CULTURAL CENTRE)
- 4. MACKIE PARK (FUTURE REDEVELOP)
- 5. HORDEN HOTEL (FUTURE DOME ADAPTIVE REUSE)
- 6. SIGNAL BOX (INVESTIGATE FUTURE REINSTATEMENT)
- 7. PEDESTRIAN OVERPASS (NOT UA)

ADDITIONAL

PUBLIC ART LOCATIONS

UA WC FACILITIES

- UPLIGHTING HERITAGE FACADES
- WAYFINDING SIGNAGE + INTERPRETIVE MATERIAL
- **UA WA FACILITIES**
 - GROUND SURFACE TREATMENT EG. PAINTING

PRECINCT 3 - MACKIE PARK + HORDON HOTEL ENVIRONS

4. MACKIE PARK (FTR REDEVELOP – REFER H+H CONCEPT DESIGN 2016 Note, original 1889 Railway Station site)

5. HORDEN HOTEL (FTR DOME CAFE, ADAPTIVE REUSE) RAILWAY PLAYGROUND (OPTION 1)



*

PRECINCT 1 - RAILWAY STATION AND ENVIRONS 1. RAILWAY STATION (FUTURE VISITORS CENTRE) 6. SIGNAL BOX (INVESTIGATE FUTURE REINSTATEMENT) 7. PEDESTRIAN OVERPASS (NOT UA) (7) UA WC FACILITIES

> GNAROJIN PARK

NOONGAR CORROBOREE GROUND

PROPOSED AT-GRADE

PEDESTRIAN

CROSSING (UA)

B

CARAVAN & CAR PARKING

FEDERAL STREET

BANNERS - THE NARROGIN EXPERIENCE

RAILWAY PLAYGROUND #2

PRIVATE

CARPARK

(INCENTIVISE

GREENING)

CARAVAN & CAR PARKING

UAWC FACILITIES RAILWAY POP-UP CAFE CARRIAGE

FREE RV PARK (INTERIM

LANDSCAPED COMMUNITY SPACE

3

PRECINCT 2 – GOODS SHED AND ENVIRONS

2. GOODS SHED (FUTURE COMMUNITY USES, REFER ADAPTIVE REUSE STRATEGY - HERITAGE INTELLIGENCE 2020) LANDSCAPED COMMUNITY SPACE FREE RV PARK (INTERIM) RAILWAY PLAYGROUND (OPTION 2) **UA WC FACILITIES**

NARROGIN CIVIC HEART

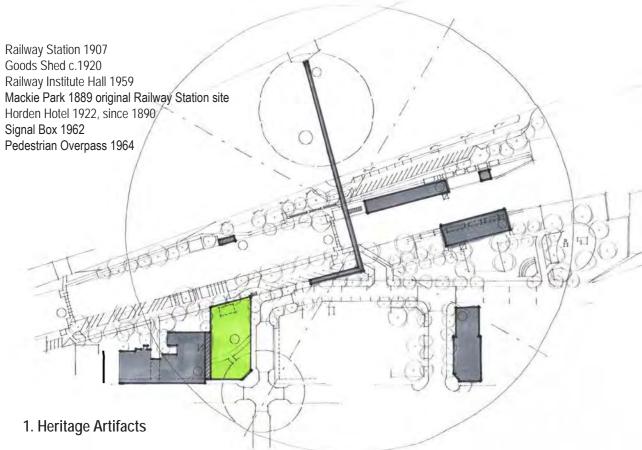
Minutes - Townscape Advisory Committee - 28 September 2021

Narrogin Heritage Railway Precinct Masterplan - annotated

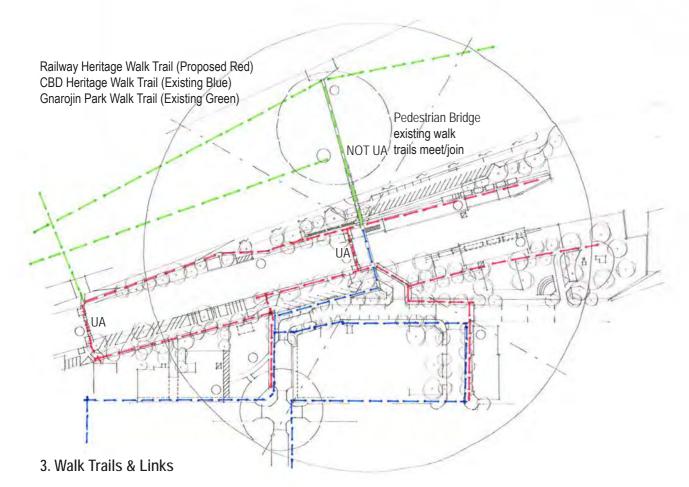
Office of Regiona Architecture

Page | 13

Shire of Narrogin



A constellation of culturally significant railway artefacts that collectively form a new, engaging place while individually representing intact, crafted examples of their building type.



Existing & proposed walk trails link the precincts and heritage artefacts into the town centre fabric and Gnarojin Park, and provide new leisure and cultural experiences for visitors and the community. The walk trails provide myriad of opportunities for creative and artistic public expression, story telling and enunciation of the *Narrogin Experience*. Shire of Narrogin

A. Railway Station and environs B. Goods Shed and environs C. Mackie Park and Horden Hotel D. Gnarojin Park E. Narrogin Civic + Commercial Heart 2. Three Precincts

Three new distinct but interlinked experiences and precincts for the community and visitors to Narrogin, forming new connections between Gnarojin Park and the CBD.



Improved amenity, thermal comfort and attractiveness provided through sustainable planting to the whole Railway environment, connecting into existing tree avenues and green spaces.

Minutes - Townscape Advisory Committee - 28 September 2021

Placemaking Strategy Diagrams



EXISTING PRECINCT CHARACTER

Pedestrian overpass (not UA) - painted ground surface Limestone retaining wall - Mackie Park - defined edges Shady Walk Trail - Egerton St - avenues of trees Existing at-grade pedestrian crossing Egerton Street - public art (mural) opportunities (rear shed &sub-station)









sources: ORA 2020 and 2021

EXISTING PRECINCT CHARACTER

Hordern Hotel/Mackie Park interface - future verandah reinstatement & uplighting

Rear facade Hordern Hotel - future refurbishment & uplight Palm tree sentries overlooking CBD from Pedestrian Overpass - public art (mural) opportunities (sub-station)







sources: ORA 2020 and 2021

GOODS SHED PLACEMAKING EXEMPLARS

Claremont Goods Shed by day - feature lighting Claremeont Goods Shed by night - green spaces Claremont Goods shed - heritage ailway artefacts as sculpture - signals, track switches







sources: developmentwa.com.au openhouseperth.com developmentwa.com.au

GOODS SHED PLACEMAKING EXEMPLARS PAGE 4 of 6

Hobart Goods Shed & Red Square - street furniture Hobart Goods Shed & Red Square - night activation Wodonga Goods Shed - introduction of innovative uses







sources: Goods Shed Red Square Hobart from foursquare.com HobartBrewCo_DSC7481-1300x868 from betasmania.com craftypint.com/bar/530/the-goods-shed



RAILWAY STATION & GOODS SHED PLACEMAKING

Railway Station - stationary steam train & carriages Goods Shed Amenities - public art opportunity - mosaics Goods Shed community open space - playful use of ground surfaces to invigorate and invite exploration





Walk Trail painted ground surfaces Artists interpretation of signal posts as sigage/interpretative material site/QR Code location Contemparary Universal Access with at-grade pedestrian rail



PUBLIC ART OPPORTUNITIES

Car/Pedestrian Zones - traffic calming device Marking Wayfinding/Walk Trails Murals - painted, mosaic



PUBLIC ART OPPORTUNITIES

Car/Pedestrian Zones - traffic calming device Placemaking community projects Cross streets - painted slow traffic indicator



PAGE 5 of 6















sources: Dale Stewart 2021 Ghost Gum Mosaic by Alison Hittmann, 2017 From Alice Springs Town Council Public Art Masterplan 2020-2030 iaks.sport/taxonomy



outdoordesign.com.au.newsinfo.rotterdams-yellow-brick-road Semaphore-Signal from funkids.com.learn.railways Pedestrian level crossing upgrade program from pta. wa.gov.au.projects



Londonist.com sources: Spirit-Trail-North-Vancouver-Crosswalk from hubs.com flickr.com/photos/blackdiamondimages



citygreen.com/case-studies/perths-first-stratavault-installation sources: Flickr from pps.org theartofchase.com (floor-muralstagcrosswalk+mural)



HERITAGE RAILWAY MEMORIES & ARTIFACTS

Require interpretative material to be made available

- c 1889 original Narrogin Railway Station building (Mackie Park site)
- c 1960s railway yard showing the signal cabin.
- c 1962 Narrogin Signal Box (stored in Pinjarra)







sources: CMP c 1889 original Railway Station building

katanning_net_narrogin

Pinjarra Railyard Western Australia Pinjarra Railyard Photos by

FREE RV CAMPING (INTERIM)

Minimum infrastructure investment

RV dump, shady trees & grass, rubbish bins, picnic tables, gravel tracks

Short walk to CBD commercial & civil centre, Gnarojin Park, & Heritage Railway Precinct Walk Trails







cources: freecampsites.net doityourselfrv.com/city-park-camping/ rv-camping-citypark from doityourselfrv_com

PUBLIC ART OPPORTUNITIES

Pedestrian Overpass at Pioneer Drive


Mural opportunities - electrical sub-stations, blank walls including shed at rear former Shire Offices & rear Railway Institute.

Artists rendition of a Corten steel cutout silohette of steam train & carriages adjacent Railway Station









sources: codaworx.com ORA photographs 2020 ORA photograph 2020 123rf.com

RAILWAY THEMED PLAYGROUNDS & NATURE PLAY

Two location options:

Option #1 Mackie Park lower end adjacent proposed Dome

PAGE 6 of 6

Option #2 Goods Shed Environs in the midst of Heritage Railway Precinct - nature playground type, not generic plastic, design & equipment







sources: buggybuddys.com.au/things-to-do/mandurah-1 earthscapeplay.com outdoordesign.com.au/landscape



7 MATTERS FOR DISCUSSION / INFORMATION

Nil

8. ACTION TRACKER REPORT UPDATE

The Townscape Advisory Committee Action Tracker is attached for reference.

The committee requested an update on the status of the information bays. They suggested that they have specific pictures and information on things to do with QR codes providing the detailed information required.

Action: The administration to provide an update on the information bays at the next meeting.

9. GENERAL BUSINESS

Ms Thomas mentioned that she had seen lease signs up at the old Shire of Narrogin Depot and was wanting to know what was happening as this area is part of the proposed Railway Precinct.

A/EMTRS responded by advising that the Shire has a number of properties, including the goods shed, that are under utilised and/or vacant. The leasing of such properties will encourage business or community groups to activate these spaces while also generating income.

The committee wished to thank Cr Bartron for his efforts in chairing the committee for the last two years.

10. CLOSURE OF MEETING

There being no further business to discuss, the Presiding Member declared the meeting closed at 6:41 pm.